East Staffordshire Strategic Housing Land Availability Assessment (SHLAA) 2021 Update





CONTENTS

_		
1.	What is a Strategic Housing Land Availability Assessment?	2
2.	Methodology	2
3.	The Local Plan	4
4.	SHLAA Review	4
5.	SHLAA Results	7
6.	2021 Results	8
7.	Burton upon Trent	10
8.	Uttoxeter	12
9.	Category 1 villages	13
10.	Category 2 villages	17
11.	Category 3 villages	23
12.	Conclusion	33
Арре	endix A – SHLAA TRAJECTORY Table	34
Appe	endix B – SHLAA Map	37
Appe	endix C – SHLAA Trajectory Map	38
Appe	endix D – Site Proformas	39

SEPARATE SHEETS TO BE VIEWED VIA THE PLANNING POLICY WEB PAGE

All Site Proformas (re: Appendix D)

Map of Burton upon Trent SHLAA Sites

Trajectory Table (re: Appendix A)

SHLAA Site Map (re: Appendix B)

SHLAA Trajectory Map (re: Appendix C)

WHAT IS A STRATEGIC HOUSING LAND AVAILABILITY ASSESSMENT?

- 1.1 A Strategic Housing Land Availability Assessment (SHLAA) is a key element of providing a robust and reliable evidence base for the East Staffordshire Local Plan. The Government requires every local planning authority to prepare a SHLAA to ensure that sufficient land is made available to deliver housing to meet future needs. The primary role of the SHLAA is to;
 - identify sites and broad locations with potential for development;
 - assess their development potential;
 - assess their suitability for development and the likelihood of development coming forward (the availability and achievability).
- 1.2 The National Planning Policy Framework, as updated in 2021 specifically requires Local Planning Authorities to identify (Paragraph 68) sufficient specific deliverable and developable sites to deliver housing throughout the remaining Plan period. Annex 2 Glossary of the NPPF sets out what are considered to be Deliverable and Developable sites;

Deliverable:

To be considered deliverable, sites for housing should be available now, offer a suitable location for development now, and be achievable with a realistic prospect that housing will be delivered on the site within five years. In particular:

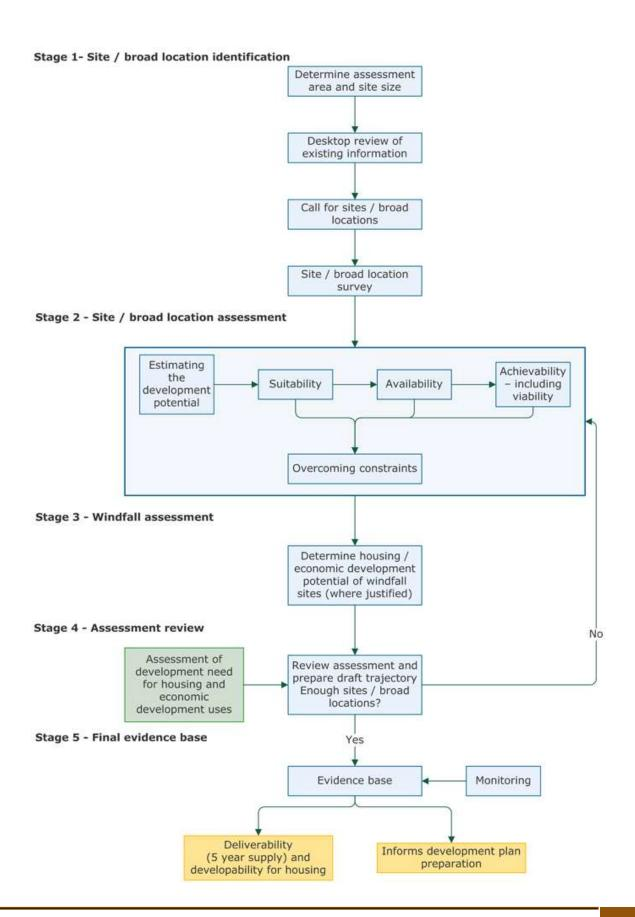
- a) sites which do not involve major development and have planning permission, and all sites with detailed planning permission, should be considered deliverable until permission expires, unless there is clear evidence that homes will not be delivered within five years (for example because they are no longer viable, there is no longer a demand for the type of units or sites have long term phasing plans).
- b) where a site has outline planning permission for major development, has been allocated in a development plan, has a grant of permission in principle, or is identified on a brownfield register, it should only be considered deliverable where there is clear evidence that housing completions will begin on site within five years.

Developable:

To be considered developable, sites should be in a suitable location for housing development with a reasonable prospect that they will be available and could be viably developed at the point envisaged.

2. METHODOLOGY

2.1 National Planning Practice Guidance (revised 2019) sets out the following stages of carrying out a SHLAA:



- 2.3 The SHLAA itself does **not** make policy decisions on future housing allocations, **nor does it allocate** sites for specific land uses.
- 2.4 However, the SHLAA does, through a robust up to date assessment process, provide an indication of potential future housing land that could be delivered across the borough, including sites within and outside of existing settlements. The SHLAA seeks to identify suitable housing sites with potential to ensure a comprehensive assessment process.
- 2.5 The inclusion of a site within the SHLAA should not be taken to imply that the Council will consider planning applications favourably.

3. THE LOCAL PLAN

3.1 The Local Plan was adopted on the 15th October 2015. The document identifies sufficient allocations and broad locations to meet the housing requirement of 11,648. Strategic Policy 4 identifies the allocated sites across the settlement hierarchy. In addition the policy identifies a windfall allowance for Burton Upon Trent and Uttoxeter of 1,459, and a housing requirement for Tier 1 and Tier 2 settlements within the settlement boundaries. Strategic Policy 4 also identifies a housing requirement to take place in the countryside on sites such as conversions, agricultural workers dwellings and rural exception sites. This strategy guides the assessment of sites within the SHLAA.

4. SHLAA REVIEW

- 4.1 East Staffordshire Borough Council prepared a SHLAA annually between 2007 and 2014. The purpose of these documents was to support the Local Plan, both at the beginning of plan preparation by providing a pool of available sites and later on assisting with the selection of sites considered suitable.
- 4.2 Now the Local Plan is adopted the purpose of the SHLAA is to identify suitable sites which will contribute to the delivery of the development strategy. The SHLAA also seeks to establish realistic assumptions about the development potential of the land identified and when the development is likely to occur.

Methodology

4.3 Following adoption of the Local Plan it is necessary to amend the methodology in previous SHLAA documents. In July 2016 East Staffordshire Borough Council held a Developer Forum. Whilst this event was not specifically targeted at the SHLAA, assumptions from the SHLAA were discussed and as a result the following changes have been made.

Principles

4.4 In previous SHLAAs viability of brownfield sites and associated market conditions at the time was a reason to push brownfield sites beyond the 5 year period. Since this time a number of brownfield sites have been approved for redevelopment, with some constructed. Therefore it is important that each site is considered on a case by case basis. Where previously identified brownfield sites are in a current use, the owners have been contacted. If the current use is expected to continue well into the Local Plan period or no response was received, then the site has been removed from the SHLAA.

Deliverability and Developability

- 4.5 In terms of assessing deliverability and developability, assumptions were made relating to the timeframe within which a site could be considered available for development. These reflect the definitions in the NPPF Glossary.
 - Sites were considered to be deliverable, and capable of being included in the
 first 5 years land supply when demonstrated to be available now, offer a
 suitable location for development now in line with the development strategy of
 the Local Plan, and be achievable with a realistic prospect that housing would
 be delivered on site within five years and, in particular that development on the
 site is viable.
 - Brownfield site landowners / agents were contacted in October 2016 to ensure that the SHLAA included the most up to date information available.
- 4.6 The proforma includes information provided by the landowner regarding their expected delivery/sale of site etc. However this information is separate to the estimated timescales of when the site could be developed taking into account the Councils full assessment of the site.

Yield

- 4.7 In relation to yield on site, following discussion at the developer forum yield was agreed as being 30dph, again unless information was provided to the contrary. There may be certain sites where a higher yield would be possible but it was agreed that 30dph on average was reasonable.
- 4.8 In addition to considering reasons for making assessments about each site, it was also important to consider reasons for excluding sites from the SHLAA. The reasons for removing sites are based on the following assumptions:
 - Yield below threshold It was considered appropriate to apply a site size and yield of above 10 units or a site area of approx 0.33ha (As this would lead to a

yield of 10 at 30dph). This was to ensure the SHLAA would be more manageable, having previously identified approximately 1900 sites.

- Built The 2021 SHLAA has removed sites which have been granted permission. Sites have been redrawn where permission has been granted on part of a previously identified site. Should any planning permissions expire on individual sites in the future, it will be for the 5 year land supply report¹ to identify these. If appropriate such sites may be included within a future SHLAA review depending on the site circumstance.
- Location unsuitable These sites are not considered deliverable or developable as they are not located within a settlement boundary or are in open countryside where greenfield development would be contrary to policy, also taking into account policies in 'Made' Neighbourhood Plans. These sites have been given a 15+ year timescale as they would be subject to a Local Plan and/or Neighbourhood plan review.
- Duplicate site –SHLAAs prior to 2017 contained a number of overlapping sites.
 All sites have been reviewed to ensure there is no overlapping or duplication of sites.
- Sites undeliverable where landowners have previously confirmed existing uses are to continue for the foreseeable future, or no information from the landowner was received as part of the 2017 update these sites were excluded from the SHLAA. It is important that the SHLAA only identifies sites which have a realistic or reasonable prospect of coming forwards for development over the plan period or subsequent plan period.

_

¹ Prepared twice a year

5. SHLAA RESULTS

- 5.1 As stated in the Methodology, the Core Outputs of the SHLAA are to produce the following:
 - a list of all sites cross-referenced to their locations on maps;
 - an assessment of each site in terms of its suitability for development, availability and achievability including whether the site/broad location is viable) to determine whether a site is realistically expected to be developed and when;
 - contain more detail for those sites which are considered to be realistic candidates for development, where others have been discounted for clearly evidenced and justified reasons;
 - the potential type and quantity of development that could be delivered on each site and broad location, including a reasonable estimate of build out rates, setting out how any barriers to delivery could be overcome and when;
 - an indicative trajectory of anticipated development and consideration of associated risks.
- 5.2 The results section of this document therefore includes the following in order to meet the above core outputs;
- 5.3 **Appendix A** includes the SHLAA Trajectory table; this identifies each site included within the SHLAA, and provides the following information;
 - 1. SHLAA reference number and the site address.
 - 2. The size of the site, and its potential yield using 30dph.
 - 3. Information about whether a site is regarded as suitable, available and achievable, and whether it is deliverable or developable.
 - 4. A detailed housing trajectory when each site is expected to come forward and what the delivery from a site would be per annum.
- 5.4 Appendix B includes the map of all sites.
- 5.5 **Appendix C** includes a map of the housing trajectory and shows each site and when it could be developed based on the information in Appendix A and the trajectory.
- 5.6 **Appendix D** then includes a blank proforma. The completed proformas for all of the SHLAA sites is available as a separate document.

6. 2021 RESULTS

- 6.1 The results following the review of all previously identified SHLAA sites and submissions are as follows:
 - The SHLAA identifies a total of 104 sites. The total site area included in the SHLAA which includes all submission sites is 712.64 ha, providing a total yield of 21,381 units.
 - Of the total sites 17 sites totalling 34.57 ha are considered developable with a total yield of 1,037 units.
 - 3 of the developable sites, are also considered deliverable with the total yield expected to be delivered in the first five years being 413.
 - Of the 104 sites identified, 85 are greenfield, 16 are brownfield sites and 3 are mixed sites.
- 6.2 The following section splits the results into various settlements within East Staffordshire. Namely Burton upon Trent and Uttoxeter, followed by the Tier 1, Tier 2 and other villages within the borough.
- 6.3 The sites highlighted in orange and in italics within the below tables are the three deliverable and developable sites which are expected to be delivered in the next five years.

Overview of changes made during the 2021 SHLAA update

6.4 Removed sites – No longer available as they have since been developed or have permission for residential units.

Site Reference	Address	Size of Site	Yield	Brown or Green Field	Area
24	Land at the rear of 61 Stafford Road, Uttoxeter	0.71	21	Green	Uttoxeter
26	Short Street Community Infants School, Stapenhill, Burton	0.5	15	Brown	Burton
44	20-24 Dovecliff Road Stretton Burton	0.38	11	Green	Burton
101	Reeves End Farm Yard	0.51	15	Brown	Yoxall

6.5 Amended sites – site areas amended due to approved residential applications resulting in a change to the original site area

Site Reference	Address	Size of Site	Yield	Brown or Green Field	Area
8	Bond Street and Green Street	0.41	12	Brown	Burton
18	Land at Rangemore	23.9	717	Green	Rangemore
42	Land at Oak Road, Denstone	3.47	104	Green	Denstone

59	Land at Derby Road, Burton on Trent (Tile store, Kwik Fit and adjacent land)	1.02	31	Brown	Burton
80	Land at Henhurst Hill, Burton	90.9	2727	Green	Burton
99	Bond Street (Offices) , Burton	0.31	9	Brown	Burton

6.6 New sites - sites submitted to the LPA since the last review in 2017.

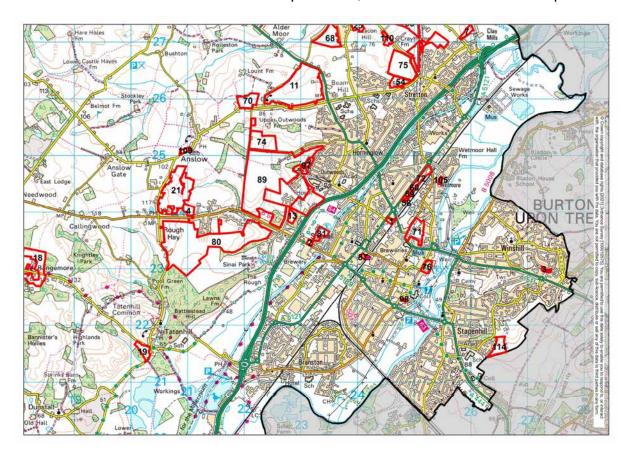
Site Reference	Address	Size of Site	Yield	Brown or Green Field	Area
100	Rear of Weaverslake Farmhouse	0.37	11	Green	Yoxall
101	Reeves End Farm Yard	0.51	15	Brown	Yoxall
102	South of Grange Farm	2.94	88	Green	Draycott
103	Sandy Lane, Great Gate	0.28	8	Green	Great Gate
104	Marchington Barracks	9.3	279	Brown	Marchington
105	Allotments, Wetmore Rd	0.59	18	Green	Burton
106	Former Bus Garages, Spath, Uttoxeter (Site 1)	0.29	9	Brown	Spath
107	Former Bus Wash, Spath, (Site 2)	0.24	7	Brown	Spath
108	Bus and Lorry Garage, Spath, Uttoxeter (Site 3)	0.27	8	Brown	Spath
109	Main Road, Anslow	1.27	38	Green	Anslow
110	Former Craythorne Golf Club	1.98	59	Brown	Rolleston
111	Catholme Farm, Catholme Lane, Barton under Needwood	1.52	46	Brown	Barton
112	Land at Sudbury Road, Yoxall	3.66	110	Green	Yoxall
113	The Willows Caravan Storage, Stubby Lane	0.86	26	Brown	Draycott
114	Land south of the Model Dairy Farm	5.66	170	Green	Burton

6.7 Removed Sites – removed from the 2021 SHLAA as they are under the agreed threshold

Site Reference	Address	Size of Site	Yield	Brown or Green Field	Area
8	Bond Street and Green Street	0.269	8	Brown	Burton
99	Bond Street (Offices) , Burton	0.11	3	Brown	Burton
103	Sandy Lane, Great Gate	0.28	8	Green	Great Gate
106	Former Bus Garages, Spath, Uttoxeter (Site 1)	0.29	9	Brown	Spath
107	Former Bus Wash, Spath, (Site 2)	0.24	7	Brown	Spath
108	Bus and Lorry Garage, Spath, Uttoxeter (Site 3)	0.27	8	Brown	Spath

7. BURTON UPON TRENT

26 sites have been identified in Burton upon Trent; these are shown on the map below.



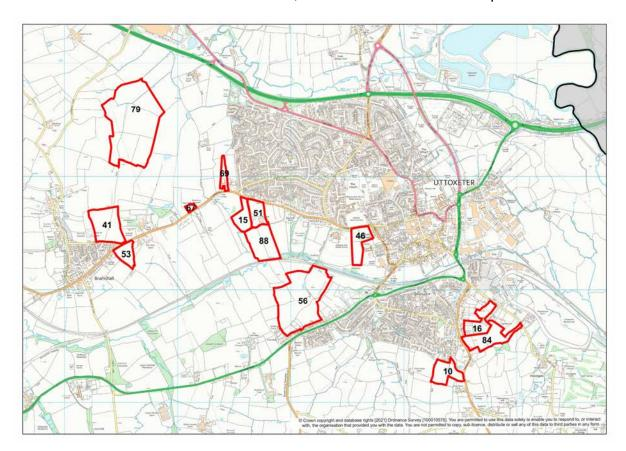
The following table identifies the sites within Burton

Site Ref	Address	Area	Yield
1	Derby Street	1.14	34
2	Shobnall Rd	0.82	25
3	Vancouver Drive	0.66	20
4	Land Rear of the Homestead, Henhurst Hill	3.16	95
7	Land at Dovecliffe Rd (26 Dovecliffe Rd) Stretton	2.28	68
11	Land North of Beamhill Road, West of Tutbury Road	45	1350
13	Reservoir Road, Burton upon Trent	2.37	71
21	Land east of Hopley Road between Henhurst Hill and Anslow	31	930
54	Land at Bitham Lane, Stretton	4.47	134

114	Land south of the Model Dairy Farm	5.66	170
105	Allotments, Wetmore Rd	0.59	18
98	Bond Street (Car Park)	0.34	10
97	Burton Hospital - Outwoods Site	2.76	83
89	Land North of Forest Road, South of Field Land and East of Outwoods Lane	103	3090
87	Curzon Street	0.51	15
81	Shobnall Sports and Social Club	3.46	104
80	Land at Henhurst Hill, Burton upon Trent	87.02	2611
76	Coors - High Street, Burton	2.9	87
75	Land North of Stretton	28.5	855
74	Land South of Beamhill Road, Burton	12.6	378
72	Derby Road, Burton	4.39	132
71	Coors - Middle Yard, Hawkins Lane	9.08	272
70	Land North of Beamhill Road	7.33	220
60	Land at Derby Road, Rykneld Metals	0.47	14
59	Land at Derby Road (Tile store, Kwik Fit and adjacent land)	0.54	16
58	Land at Derby Road, Graham Fletcher Coaches	0.39	12

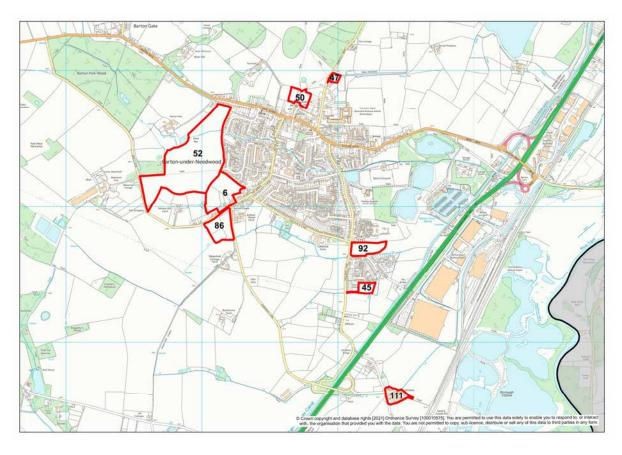
8. UTTOXETER

10 sites have been identified in Uttoxeter; these are shown on the map below.



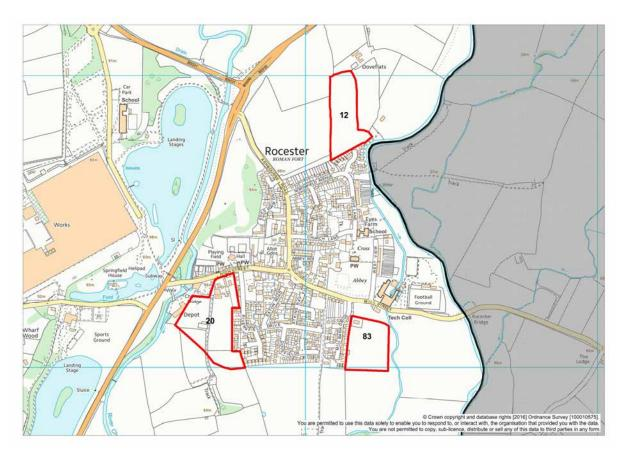
Site Ref	Address	Area	Yield
10	Land South of Demontfort Way	4.12	124
15	Land South of Bramshall Road, adj. Ryecroft Lodge	3	90
16	Land south of Wood Lane, Uttoxeter	4	120
46	Land at Stone Road, Uttoxeter	3.96	119
51	Roycroft Lodge, Uttoxeter	3.1	93
56	Blounts Green Farm, Stafford Road, Uttoxeter	19.44	583
69	Land to the West of Uttoxeter	1.36	41
79	Land West of Uttoxeter (Parks Fm)	28.19	846
84	Land East of Highwood Road and West of Wood Ln	5.72	172
88	Land South of Bramshall Road, inc Ryecroft Farm, Uttoxeter	6.56	197

BARTON UNDER NEEDWOOD



Site Ref	Address	Area	Yield
6	Land to the North West of Barton under Needwood	5.15	155
45	Land at Hardy Close	0.9	27
47	Land at Dunstall Road	0.42	13
50	Land at Radhurst	1.55	46
52	Barton Park Farm	21.8	654
86	Land off Bar Lane and Dogshead Lane	3.25	97
92	Land at Efflinch Lane	2.1	63
111	Catholme Farm, Catholme Lane, Barton under Needwood	1.52	46

ROCESTER



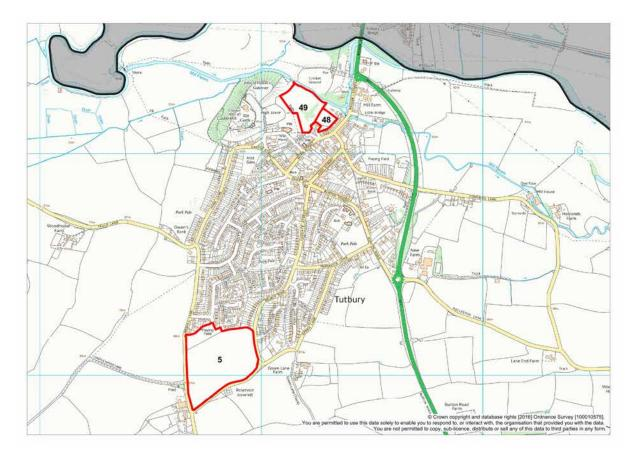
Site Ref	Address	Area	Yield
12	Land off Northfield Avenue, Rocester	2.26	68
20	Land at Main Street, Rocester	4.1	123
83	The Beeches and Land Adjacent Mill Street, Rocester	2.39	72

ROLLESTON ON DOVE



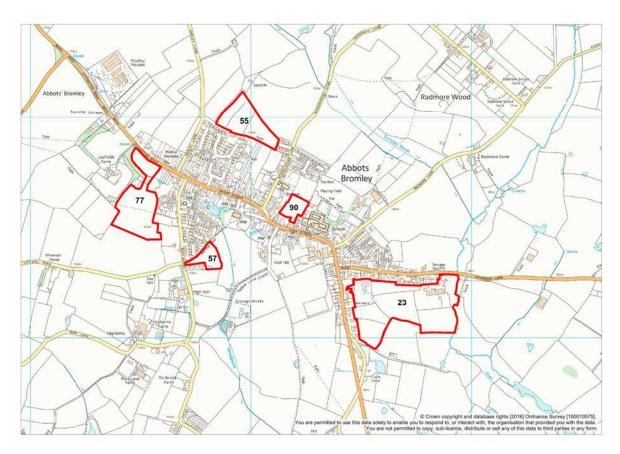
Site Ref	Address	Area	Yield
25	Land at Craythorne Road/ Beacon Road	3.4	102
33	Land South of Walford Road, Rolleston on Dove	7.53	226
68	Knowles Hill, Rolleston	10.85	325
73	Land North of Station Road, Rolleston on Dove	5.01	150
110	Former Craythorne Golf Club and Centre	1.98	59

TUTBURY



Site Ref	Address	Area	Yield
5	Land at Belmot Road, Tutbury	8.5	255
48	Land at Manor Farm, Tutbury	0.57	17
49	Land adjacent to Manor Farm Tutbury	2.28	68

ABBOTS BROMLEY



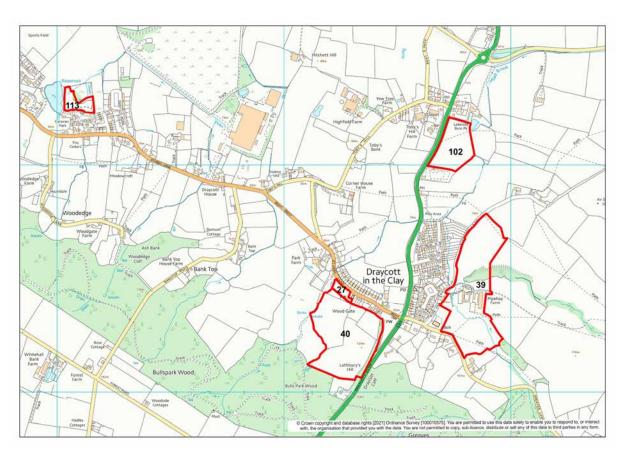
Site Ref	Address	Area	Yield
23	Land at Ashbrook Lane, Abbots Bromley	10.63	319
55	Land at Bagots View, Abbots Bromley	3.16	95
57	Land off Goose Lane, Abbots Bromley	1	30
77	Land South of Uttoxeter Road, Abbots Bromley	4.6	138
90	Land North of High Street, Abbots Bromley	0.91	27

DENSTONE



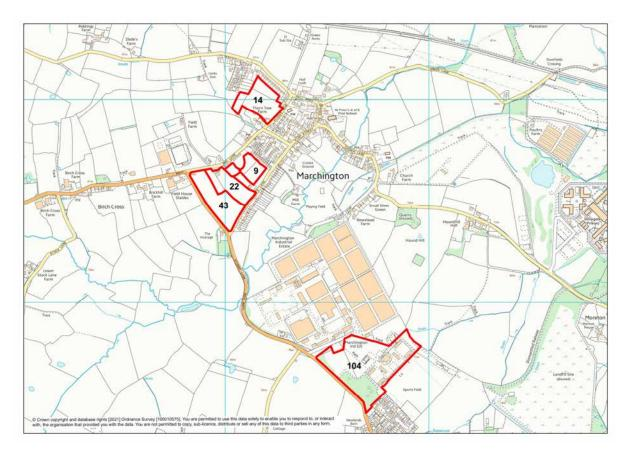
Site Ref	Address	Area	Yield
42	Land at Oak Road, Denstone	2.97	89
65	Land at The Croft, College Road, Denstone	1.24	37
66	Land to the South of Denstone	1.5	45
82	Land to the rear of Brook House Denstone	1.4	42
91	The Dingle, off College Rd, Denstone	0.72	22
93	Land off College Road, Denstone	1.25	37
95	Land south of Vinewood Farm, Marlpit Lane, Denstone	0.81	24

DRAYCOTT IN THE CLAY



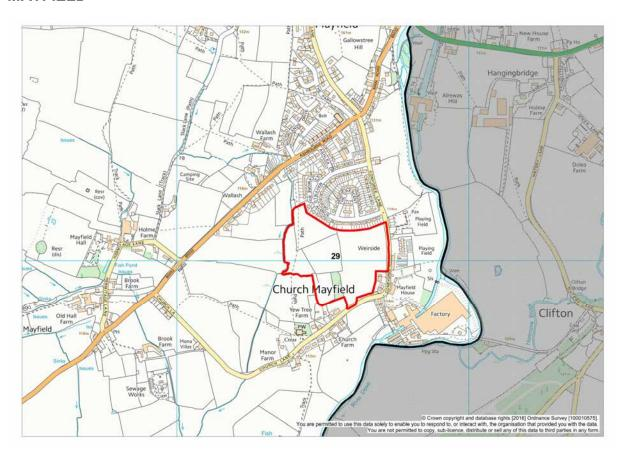
Site Ref	Address	Area	Yield
27	Land at Stubby Lane, Draycott in the Clay	0.36	11
39	Land East of Draycott-in-the-Clay	9.98	300
40	Land West of Draycott-in-the-Clay	8.5	255
102	South of Grange Farm	2.94	88
113	The Willows Caravan Storage, Stubby Lane	0.86	26

MARCHINGTON



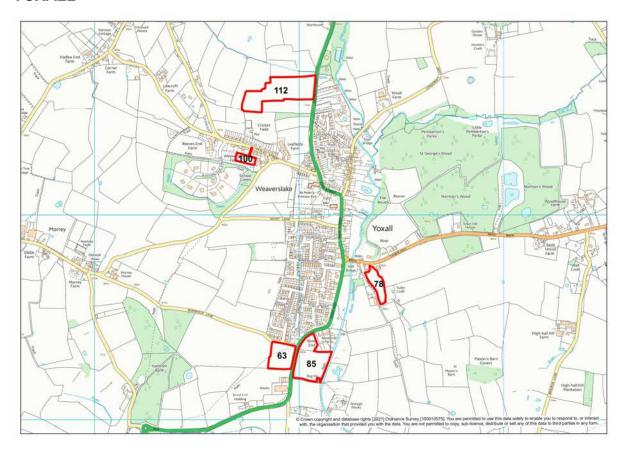
Site Ref	Address	Area	Yield
9	Jacks Lane, Marchington	1.34	40
14	Land at Allens Lane, Marchington	2.8	84
22	Land between Bag Lane and Jacks Lane, Marchington	2.05	62
43	Land along the B5017, Marchington	3.14	94
104	Marchington Barracks	9.3	279

MAYFIELD



Site Ref	Address	Area	Yield
29	Land off Coneygree Lane, Church Mayfield, Staffordshire	7.9	237

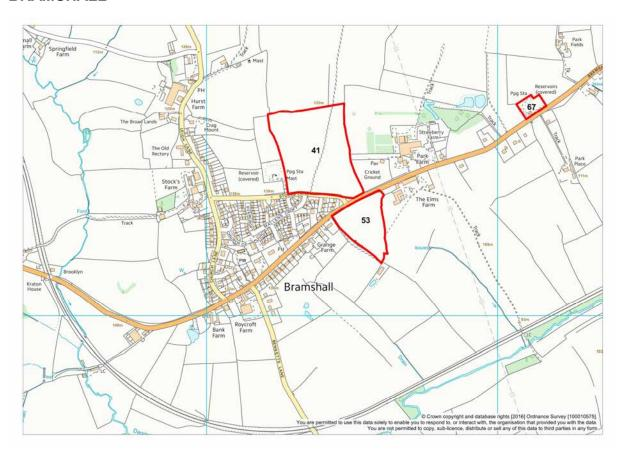
YOXALL



Site Ref	Address	Area	Yield
63	Land off Bondfield Lane, Yoxall	1.4	42
78	Land at Browns Lane, Yoxall	0.86	26
85	Land East of Bondfield Lane, Yoxall	2.66	80
100	Rear of Weaverslake Farmhouse	0.37	11
112	Land at Sudbury Road, Yoxall	3.66	110

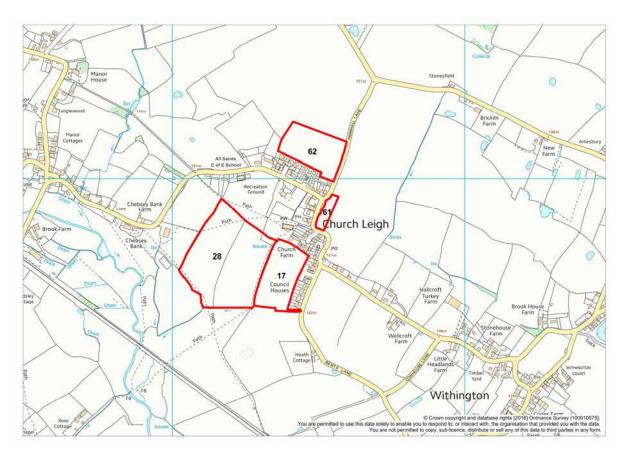
11. CATEGORY 3 VILLAGES

BRAMSHALL



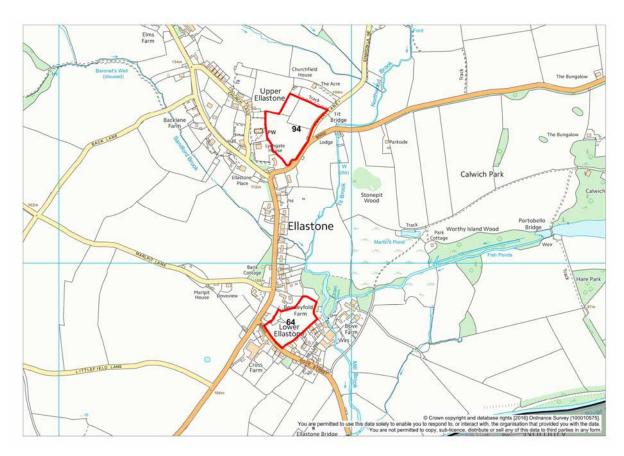
Site Ref	Address	Area	Yield
41	Land at Bramshall, Uttoxeter	7.32	220
53	Land along Bramshall Road, Bramshall	2.56	77
67	Covered (Redundant) Reservoir, Bramshall Road	0.48	14

CHURCH LEIGH



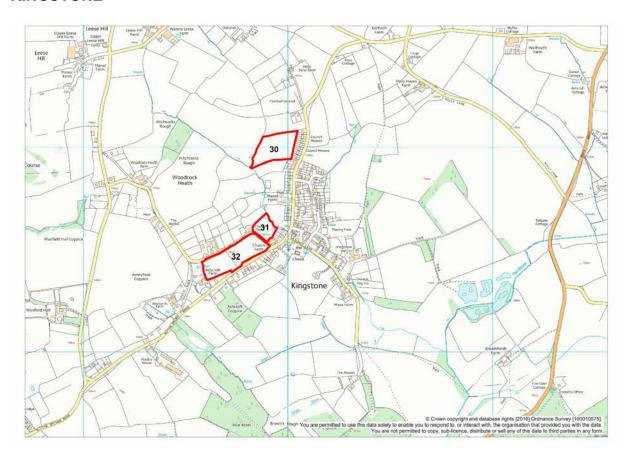
Site Ref	Address	Area	Yield
17	Land South East of Church Leigh	2.7	81
28	Land adjacent to All Saints Church, Leigh	7.52	226
61	Land off Park Hall Road, Church Leigh	0.41	12
62	Land to the North of Church Leigh	2.62	79

ELLASTONE



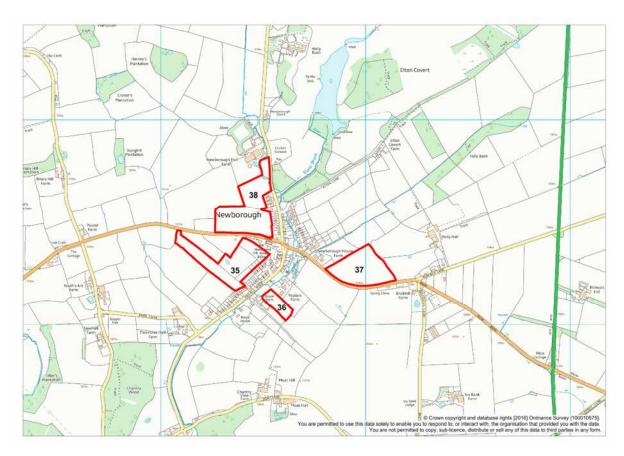
Site Ref	Address	Area	Yield
64	Land off Dove Street, Ellastone	1.67	50
94	Churchfields, Watery Lane, Ellastone	2.85	85

KINGSTONE



Site Ref	Address	Area	Yield
30	Land adjacent to Council Houses, Kingstone, Uttoxeter	2.4	72
31	Land adjacent to Cherry Trees, Kingstone, Uttoxeter	0.89	27
32	Land along Potts Lane, Kingstone, Uttoxeter	3.23	97

NEWBOROUGH



Site Ref	Address	Area	Yield
35	Land between Church Lane and Yoxall Road	4.71	141
36	Land at Yoxall Road, Newborough	0.98	29
37	Land East of Newborough	3.98	119
38	Land West of Newborough	5.64	169

RANGEMORE



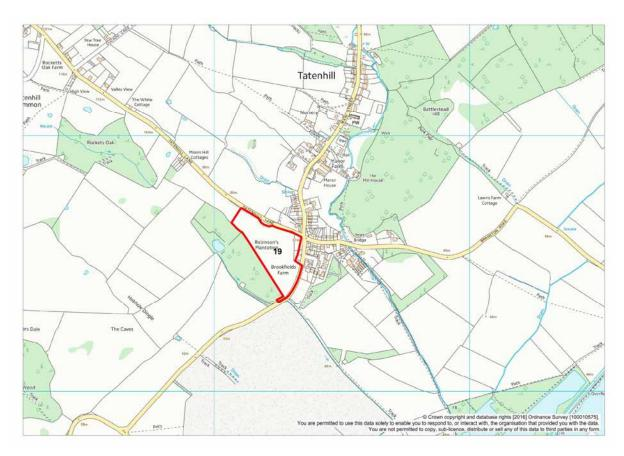
Site Ref	Address	Area	Yield
18	Land at Rangemore	23.7	711

STUBWOOD



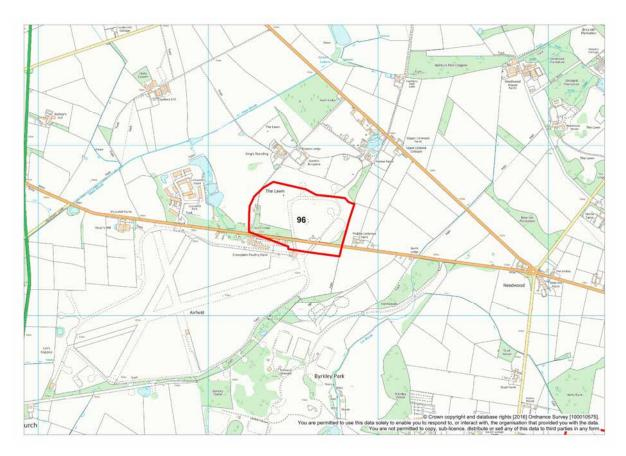
Site Ref	Address	Area	Yield
34	Land at Stubwood, Uttoxeter	0.46	14

TATENHILL



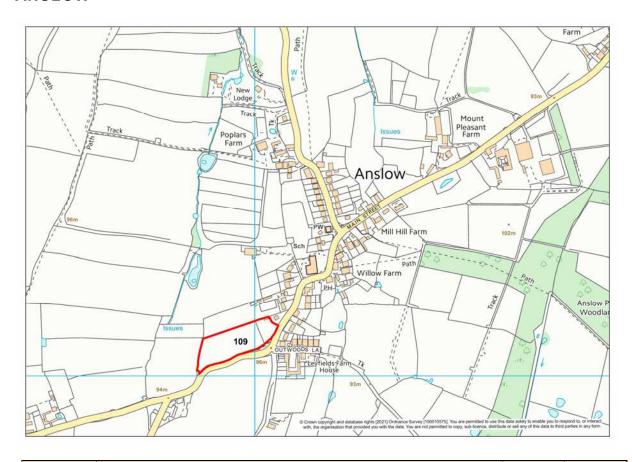
Site Ref	Address	Area	Yield
19	Land at Tatenhill	4.37	131

NEEDWOOD



Site R	Address	Area	Yield
96	Land next to B5234, Needwood	19.12	574

ANSLOW



Site Ref	Address	Area	Yield
109	Main Road, Anslow	1.27	38

12. CONCLUSION

12.1 The Council's SHLAA has identified a total of 104 sites within the Borough. All bar one of these sites have a potential yield of over ten units. Whilst this document makes judgements about the suitability of sites, and their deliverability, these judgements in no way indicate that a site will actually come forward for housing development, nor that it would receive planning permission should it be applied for. As described above, the assessment considers a variety of factors to determine whether or not a site is suitable.

SHLAA Statistics:

SHLAA Statistics - 2021 update	Total number of sites	Potential total yield of sites	Total area of sites (ha)
Total SHLAA Sites	104	21,381	712.64
Greenfield Sites	85	19,279	642.60
Brownfield Sites	16	1,684	56.12
Mixed Sites	3	418	13.92
0 – 5 years	3	413	13.77
6 – 15 years	14	624	20.80
15+ years	87	20,344	678.07
Not developable	87	20,344	678.07

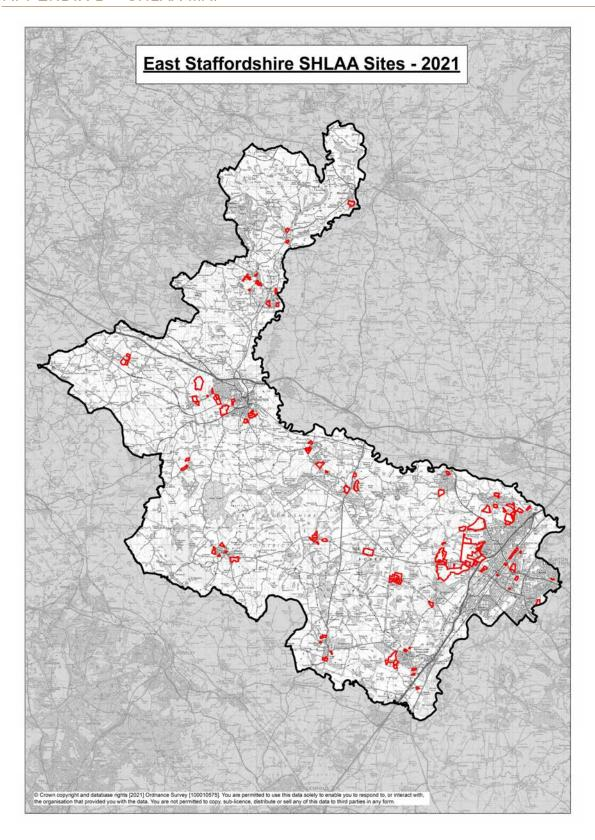
- 12.2 Of the sites identified, the Council has identified 17 developable sites, that is, sites which could (if planning permission were granted) come forward for housing development and be delivered, of which 3 sites are considered deliverable (could commence within the first five years (2020/21-2025/26). These are sites which are consistent with the development strategy set out in the Local Plan or consistent with Neighbourhood Plans.
- 12.3 The location of these sites can be seen on the map in Appendix C, which shows sites in relation to where they fall within the housing trajectory.

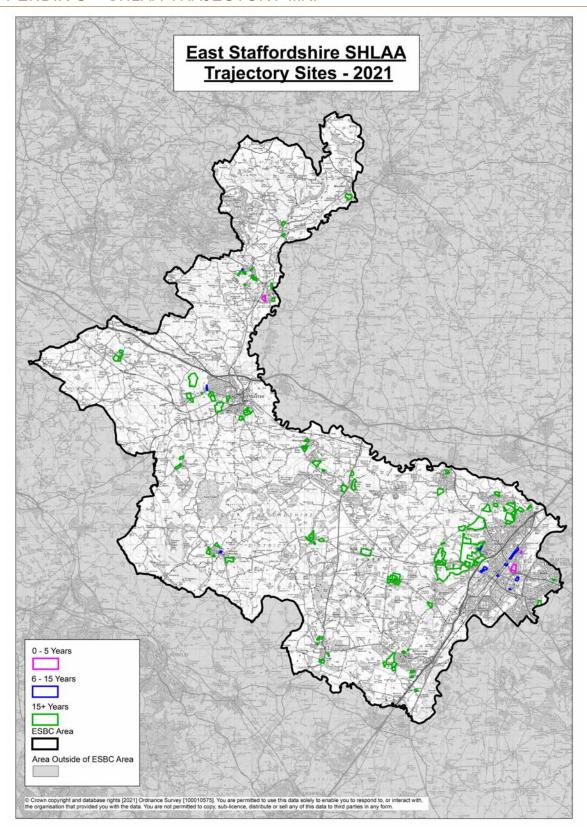
SHLAA 2021 Trajectory

Site Reference	Address	Size of Site	Yield	Brown or Green Field	Area	In a NP Area	Available	Achievable	Deliverable	Suitable	Developable	Timescale	2021/	2022/ 23	2023/ 24	2024/	2025/ 26	2026/ 27	2027/ 28	2028/	2029/ 30	2030/ 31	2031/ 32	2032/ 33	2033/ 34	2034/ 35	36	15 yrs+
1	Derby Street	1.14	34	Brown	Burton	Yes	No	No	No	Yes	Yes	6 - 15 years											34					
2	Shobnall Rd	0.82	25	Brown	Burton	Yes	No	No	No	Yes	Yes	6 - 15 years											25					
3	Vancouver Drive	0.66	20	Green	Burton	Yes	Yes	No	No	No	No	15 + years																20
4	Land Rear of the Homestead, Henhurst Hill, Burton	3.16	95	Green	Burton	Yes	Unknown	No	No	No	No	15 + years																95
5	Land at Belmot Road, Tutbury	8.5	255	Green	Tutbury	No	Yes	No	No	No	No	15 + years																255
6	Land to the North West of Barton under Needwood	5.15	155	Green	Barton	No	Yes	No	No	No	No	15 + years																155
7	Land at Dovecliffe Rd (26 Dovecliffe Rd) Stretton	2.28	68	Green	Burton	Yes	No	No	No	No	No	15 + years																68
9	Jacks Lane, Marchington	1.34	40	Green	Marchington	Yes	Yes	No	No	No	No	15 + years																40
10	Land South of Demontfort Way	4.12	124	Green	Uttoxeter	Yes	Unknown	No	No	No	No	15 + years																124
11	Land North of Beamhill Road, West of Tutbury Road, Burton	45	1350	Green	Burton	Yes	No	No	No	No	No	15 + years																1350
12	Northfield Avenue, Rocester	2.26	68	Green	Rocester	No	Yes	No	No	No	No	15 + years								-					-	-		68
13	Reservoir Road, Burton upon Trent	2.37	71	Green	Burton	Yes	No	No	No	No	No	15 + years													_	\rightarrow		71
14	North of Allens Lane, Marchington	2.8	84	Green	Marchington	Yes	Yes	No	No	No	No	15 + years																84
	Land South of Bramshall Road (Top), inc										191									-	- 1							
15	Ryecroft Farm, Uttoxeter	3	90	Green	Uttoxeter	Yes	No	No	No	No	No	15 + years																90
16	Land south of Wood Lane, Uttoxeter	4	120	Green	Uttoveter	Yes	Yes	No	No	No	No	15 + years																120
17	Land South East of Church Leigh	2.7	81	Green	Church Leigh	No	Yes	No	No	No	No	15 + years																81
18	Land at Rangemore	23.7	711	Green	Rangemore	Yes	Yes	No	No	No	No	15 + years																711
19	Land at Tatenhill	4.37	131	Green	Tatenhill	Yes	Yes	No	No	No	No	15 + years																131
20	Land at Main Street, Rocester	4.1	123	Green	Rocester	No	Yes	Yes	Yes	Yes	Yes	0 - 5 years		20	30	40	33											
21	Land east of Hopley Road between Henhurst Hill and Anslow	31	930	Green	Burton	Yes	Yes	No	No	No	No	15 + years																930
22	Land between Bag Lane and Jacks Lane, Marchington	2.05	62	Green	Marchington	Yes	Yes	No	No	No	No	15 + years																62
23	Land at Ashbrook Lane, Abbots Bromley	10.63	319	Green	Abbots Bromley	Yes	Yes	No	No	No	No	15 + years																319
25	Land at Craythorne Road, Rolleston	3.4	102	Green	Rolleston	Yes	Yes	No	No	No	No	15 + years														1		102
27	Land at Stubby Lane, Draycott in the Clay	0.36	11	Green	Draycott	No	Yes	No	No	No	No	15 + years																11
28	Land adjacent to All Saints Church, Church Leigh,	7.52	226	Green	Church Leigh	No	Yes	No	No	No	No	15 + years																226
29	Land off Coneygree Lane, Church Mayfield	7.9	237	Green	Mayfield	No	Yes	No	No	No	No	15 + years																237
30	Land adjacent to Council Houses, Kingstone, Uttoxeter	2.4	72	Green	Kingstone	No	Yes	No	No	No	No	15 + years																72
31	Land adjacent to Cherry Trees, Kingstone, Uttoxeter	0.89	27	Green	Kingstone	No	Yes	No	No	No	No	15 + years																27
32	Land along Potts Lane, Kingstone, Uttoxeter	3.23	97	Green	Kingstone	No	Yes	No	No	No	No	15 + years																97
33	Land South of Walford Road, Rolleston on Dove, Staffordshire	7.53	226	Green	Rolleston	Yes	Yes	No	No	No	No	15 + years																226
34	Land at Stubwood, Uttoxeter	0.46	14	Green	Stubwood	Yes	Yes	No	No	No	No	15 + years																14
35	Land between Church Lane and Yoxall Road, Newborough	4.71	141	Green	Newborough	Yes	Yes	No	No	No	No	15 + years																141
36	Land at Yoxall Road, Newborough	0.98	29	Green	Newborough	Yes	Yes	No	No	No	No	15 + years																29
37	Land East of Newborough	3.98	119	Green	Newborough	Yes	Yes	No	No	No	No	15 + years																119
38	Land West of Newborough	5.64	169	Green	Newborough	Yes	Yes	No	No	No	No	15 + years			السيال													169
39	Land East of Draycott in the Clay	9.98	300	Mix	Draycott	No	Yes	No	No	No	No	15 + years			Ţ., J.													300
40	Land West of Draycott in the Clay	8.5	255	Green	Draycott	No	Yes	No	No	No	No	15 + years																255
41	Land at Bramshall, Uttoxeter	7.32	220	Green	Bramshall	No	Yes	No	No	No	No	15 + years																220
42	Land at Oak Road, Denstone	2.97	89	Green	Denstone	Yes	Yes	No	No	No	No	15 + years																89
43	Land along the 85017, Marchington	3.14	94	Green	Marchington	Yes	Yes	No	No	No	No	15 + years																94
45	Land at Hardy Close, Barton under Needwood	0.9	27	Green	Barton	No	No	No	No	No	No	15 + years																27
46	Land at Stone Road, Uttoxeter	3.96	119	Green	Uttoxeter	Yes	Yes	No	No	No	No	15 + years																119
47	Land at Dunstall Road, Barton under Needwood	0.42	13	Green	Barton	No	Yes	No	No	No	No	15 + years																13

Site Reference	Address	Size of Site	Yield	Brown or Green Field	Area	In a NP Area	Available	Achievable	Deliverable	Suitable	Developable	Timescale	2021/	2022/ 23	2023/	2024/ 25	2025/ 26	2026/	2027/	2028/	2029/ 30	2030/	2031/ 32	2032/	2033/ 34	2034/ 35	2035/ 36	15 yrs+
48	Land at Manor Farm, Tutbury	0.57	17	Green	Tutbury	No	Yes	No	No	No	No	15 + years																17
49	Land adjacent to Manor Farm, Tutbury	2.28	68	Green	Tutbury	No	Yes	No	No	No	No	15 + years																68
50	Land at Radhurst, Barton under Needwood	1.55	46	Green	Barton	No	Yes	No	No	No	No	15 + years																46
51	Roycroft Lodge, Uttoxeter	3.1	93	Green	Uttoxeter	Yes	Yes	No	No	No	No	15 + years																93
52	Barton Park Farm, Barton under Needwood	21.8	654	Green	Barton	No	Unknown	No	No	No	No	15 + years																654
53	Land along Bramshall Rd, Bramshall, Uttoxeter	2.56	77	Green	Bramshall	No	Yes	No	No	No	No	15 + years																77
54	Land at Bitham Lane, Stretton	4.47	134	Green	Burton	Yes	Yes	No	No	No	No	15 + years																134
55	Land at Bagots View, Abbots Bromley	3.16	95	Green	Abbots Bromley	Yes	Yes	No	No	No	No	15 + years																95
56	Blounts Green Farm, Stafford Road, Uttoxeter	19.44	583	Green	Uttoxeter	Yes	Yes	No	No	No	No	15 + years																583
57	Land off Goose Lane, Abbots Bromley	1	30	Green	Abbots Bromley	Yes	Yes	No	No	No	No	15 + years																30
58	Land at Derby Road, Burton on Trent (Graham Fletcher Coaches)	0.39	12	Brown	Burton	Yes	No	Yes	No	Yes	Yes	6 - 15 years											12					
59	Land at Derby Road, Burton on Trent (Tile store, Kwik Fit and adjacent land)	0.54	16	Brown	Burton	Yes	No	Yes	No	Yes	Yes	6 - 15 years											16					
60	Land at Derby Road, Burton on Trent (Rykneld Metals)	0,47	14	Brown	Burton	Yes	Unknown	Yes	No	Yes	Yes	6 - 15 years											14					
61	Land off Park Hall Lane, Church Leigh	0.41	12	Green	Church Leigh	No	Yes	No	No	No	No	15 + years																12
62	Land to the North of Church Leigh	2.62	79	Green	Church Leigh	No	Yes	No	No	No	No	15 + years																79
63	Land off Bondfield Lane, Yoxall	1.4	42	Green	Yoxall	Yes	Yes	No	No	No	No	15 + years																42
64	Land off Dove Street, Ellastone	1.67	50	Green	Ellastone	No	Yes	No	No	No	No	15 + years																50
65	Land at The Croft, College Road, Denstone	1.24	37	Green	Denstone	Yes	Yes	No	No	No	No	15 + years																37
66	Land to the south of Denstone	1.5	45	Green	Denstone	Yes	Yes	No	No	No	No	15 + years																45
67	Covered (Redundant) Resevoir, Bramshall Rd,	0.48	14	Mix	Bramshall	Yes	Yes	No	No	No	No	15 + years																14
68	Bramshall Knowles Hill, Rolleston	10.85	325	Green	Rolleston	Yes	Yes	No	No	No	No	15 + years												i i				325
69	Land Adjacent West of Uttoxeter	1.36	41	Green	Uttaxeter	Yes	Yes	Unknown	No.	Yes	Yes	6 - 15 years											11	30				
70	Land North of Beamhill Rd, Burton	7.33	220	Green	Burton	Yes	Yes	No	No	No	No	15 + years															,	220
71	Coors Land - Middle Yard, off Hawkins Ln	9.08	272	Brown	Burton	No	Yes	Yes	Yes	Yes	Yes	0 - 5 years				40	60	60	80	32								
72	Derby Rd, Burton	4.39	132	Brown	Burton	Yes	No	Yes	No	Yes	Yes	6 - 15 years											25	30	30	30	17	
73	Land north of Station Rd. Rolleston	5.01	150	Green	Rolleston	Yes	Yes	No	No	No	No	15 + years																150
74	Land south of Beamhill rd, East of Outwoods	12.6	378	Green	Burton	Yes	Yes	No	No	No	No	15 + years																378
75	Land north of Stretton, Burton	28.5	855	Green	Burton	Yes	Yes	No	No	No	No	15 + years																855
	Coors Offices, High Street, Burton	2.9	87	Brown	Burton	No	Yes	Unknown	No	Yes	Yes	6 - 15 years											30	30	27			
77	Land South of Uttoxeter Road, Abbots Bromley	4,6 0.86	138 26	Green	Abbots Bromley	Yes	Yes	No	No	No	No	15 + years								_								138
78 79	Land at Browns Lane, Yoxall Land west of Uttoxeter and Parks Fm	28.19	846	Green	Voxall Uttoxeter	Yes No	Yes	No No	No No	No No	No No	15 + years 15 + years														-		846
80	Land at Henhurst Hill, Burton	87.02	2611	Green	Burton	Yes	Yes	No	No	No	No	15 + years							_									2611
	Shobnall Sports & Social Club, Burton	3.46	104	Mix	Burton	Yes	Yes	No	No	Yes	Yes	6 - 15 years											30	30	30	14		
82	Land rear of Brook house, Denstone	1.4	42	Green	Denstone	Yes	Yes	No	No	No	No	15 + years																42
83	The Beeches and land adjoining Millholme, Rocester	2.39	72	Green	Rocester	No	Yes	No	No	No	No	15 + years																72
84	Land East of Highwood Road and West of Wood Lane, Uttoxeter	5.72	172	Green	Uttoxeter	Yes	Yes	No	No	No	No	15 + years																172
85	Land East of Bonfield Lane, Yoxall	2.66	80	Green	Yoxall	Yes	Yes	No	No	No	No	15 + years																80
86	Land off Bar Lane and Dogshead Lane, Barton under Needwood	3.25	97	Green	Barton	No	Yes	No	No	No	No	15 + years																97
87	Curzon Street, Burton	0.51	15	Brown	Burton	Yes	No	No	No	Yes	Yes	6 - 15 years											15					
88	Land South of Bramshall Road (Bottom), inc Ryecroft Farm, Uttoxeter	6.56	197	Green	Uttoxeter	Yes	Yes	No	No	No	No	15 + years																197
89	Land north of Forest Rd, south of Field Ln & east of Outwoods Ln, Burton	103	3090	Green	Burton	Yes	Yes	No	No	No	No	15 + years																3090
90	Land north of High St, Abbots Bromley	0.91	27	Green	Abbots Bromley	Yes	Yes	No	No	Yes	Yes	6 - 15 years											27					
91	The Dingle, off College Rd, Denstone	0.72	22	Green	Denstone	Yes	Yes	No	No	No	No	15 + years																22

Site Reference	Address	Size of Site	Yield	Brown or Green Field	Area	In a NP Area	Available	Achievable	Deliverable	Suitable	Developable	Timescale	2021/	2022/	2023/ 24	2024/ 25	2025/ 26	2026/ 27	2027/ 28	2028/	2029/ 30	2030/ 31	2031/ 32	2032/ 33	2033/ 34	2034/ 35	2035/ 36	15 yrs+
92	Land at Efflinch Ln, Barton under Needwood	2.1	63	Green	Barton	No	Yes	No	No	No	No	15 + years																63
93	Land off College Road, Denstone	1.25	37	Green	Denstone	Yes	Yes	No	No	No	No	15 + years		ž.														37
94	Churchfields, Water Lane, Ellastone	2.85	85	Green	Ellastone	No	Yes	No	No	No	No	15 + years																85
95	Land south of Vinewood Farm, Marlpit Lane, Denstone	0.81	24	Green	Denstone	Yes	Yes	Unknown	No	Yes	Yes	6 - 15 years											24					
96	Land next to 85234, Needwood	19.12	574	Brown	Needwood	Part	Yes	No	No	No	No	15 + years																574
97	Burton Hospital - Outwoods site	2.76	83	Brown	Burton	Yes	No	Yes	No	Yes	Yes	6 - 15 years											30	30	23			
98	Bond Street (car park) , Burton	0.34	10	Brown	Burton	No	No	No	No	Yes	Yes	6 - 15 years											10					
100	Rear of Weaverslake Farmhouse	0.37	11	Green	Yoxall	Yes	Yes	No	No	No	No	15 + years																11
102	South of Grange Farm	2.94	88	Green	Draycott	Yes	Yes	No	No	No	No	15 + years																88
104	Marchington Barracks	9.3	279	Brown	Marchington	Yes	Yes	No	No	No	No	15 + years																279
105	Allotments, Wetmore Rd	0.59	18	Green	Burton	No	Yes	Yes	Yes	Yes	Yes	0 - 5 years											18					
109	Main Road, Anslow, DE13 9QD	1.27	38	Green	Anslow	Yes	Yes	No	No	No	No	15 + years																38
110	Former Craythorne Golf Club and Centre	1.98	59	Brown	Rolleston	Yes	Yes	No	No	No	No	15 + years																59
111	Catholme Farm, Catholme Lane, Barton under Needwood, DE13 8DA	1.52	46	Brown	Barton	No	Yes	No	No	No	No	15 + years																46
112	Land at Sudbury Road, Yoxall	3.66	110	Green	Yoxall	Yes	Yes	No	No	No	No	15 + years																110
113	The Willows Caravan Storage, Stubby Lane, DE6 5BU	0.86	26	Brown	Draycott	No	Yes	No	No	No	No	15 + years																26
114	Land south of the Model Dairy Farm	5.66	170	Green	Burton	No	Yes	No	No	No	No	15 + years																170
		12 2				12						Annual Total	0	20	30	80	93	60	80	32	0	0	321	150	110	44	17	20,344
												Cummulative Total	0	20	50	130	223	283	363	395	395	395	716	866	976	1,020	1,037	





APPENDIX D - SITE PROFORMAS

A blank proforma is detailed below. The completed proformas for each site can be found in the accompanying document.

Site Address:						Site Ref:					
Site Area (ha):		Pote	ential Yield:		Re	lated SHLAA Site	e Ref No's:				
Map/Pictures:											
© Crown copyright and interact with, the organ parties in any form.											
Summary:											
Is the Site:	Available?		Is the site: Ac	hievable?		If YES to bo					
Is the Site:	Suitable?		If YES to Suit	able then th	ne site i	is: Developable					
Brownfield or Gr	eenfield?		In a Neighbourhood Plan Area?								

Constraints?*		* are there	e any issues that w	would prevent res	idential	use?			
If yes what are they:									
Can they be over	come?								
When could the sideveloped?	site be			What would build rate b					
Existing Strategion policy:	Local Plan								
Are there any nate restrictions?	tional policy								
Are there any p site which wou deve				If yes, what:					
Would residenti an impact on th	-	1		If yes, what:					
What are the sur and character of	- 1								
Are t	here likely to b	e any imp	pacts on the v	iability of dev	velopr	ment in relati	on to the fo	llowing:	
Market Factors:									
Cost Factors:									
Delivery Factors:									

		Landow	ner Inform	nation:			
Is the Landowner of the site known?		Are there any existing leases/Ownership issues/multiple lando					
Do they intend to						,	
Comments:		'			When are the develop/se		
		Planning /	Application	History	/ :		
Are there any pla	nning applicati	ons relating to resider	ntial use or	the site	e?		
If yes, give details:							
		Additiona	al Site Info	rmation	:		
What is the curre site?	nt use of the						
Are there any exi buildings on the	-						
What was the prethe site?							